

City of Bellbrook

15 E. Franklin Street Bellbrook, Ohio 45305

T (937) 848-4666 F (937) 848-5190

www.cityofbellbrook.org

BELLBROOK VILLAGE REVIEW BOARD PUBLIC HEARING May 4, 2021 AGENDA

1. CALL TO ORDER

- 2. ROLL CALL
- 3. APPROVAL OF PRIOR MINUTES OF JANUARY 6, 2021
- 4. OLD BUSINESS
- **5. NEW BUSINESS**
 - VRB 21-30 13 S Main Street Projecting Sign
 - VRB 21-39 100 E Franklin Street Demolition Request
 - VRB 21-41 76 Bellbrook Plaza Wall Sign
 - VRB 21-49 129 W Franklin Street Ground Sign

6. OPEN DISCUSSION

7. ADJOURNMENT

Zoom Webinar Info

ID: 818 9036 9638

Password: 921682

RECORD OF PROCEEDINGS Minutes of Bellbrook Village Review Board Meeting January 6, 2021

PRESENT: Thad Camp Jen Bowersock Jackie Greenwood Jeff Owens, Chair

Also present was Planning and Zoning Administrator Jessica Hansen.

<u>CALL TO ORDER:</u> Chairman Owens called the meeting to order at 6:00 pm.

ROLL CALL: Mr. Camp, yes; Mrs. Bowersock, yes; Mrs. Greenwood, yes; Chairman Owens, yes.

Mr. Camp made a motion to excuse Mrs. McGill from the meeting. Mrs. Bowersock seconded the motion. All were in favor. The motion passed 4-0.

FORMAL APPROVAL OF MINUTES:

After polling members of Board, as there were no corrections or additions to the regular meeting minutes of November 4, 2020, Mr. Owens declared the minutes approved as written.

OLD BUSINESS - none

NEW BUSINESS

• VRB 20-147 Conditional Use (9 W Franklin)

<u>Mrs. Hansen</u> presented the staff report for the request for a conditional use to operate a microblading/permanent makeup studio at 7 E Franklin. The business will be open Monday through Friday from 9 AM until 5 PM by appointment only. The property is owned by Bella Hart. The board heard and approved a similar business last year. Microblading is a form of semi-permanent tattooing with very fine strokes. The use fits with the intent of the B-4 district and staff recommends approval to the Planning Board.

<u>Mrs. Greenwood</u> stated she thinks this sounds like a good business for downtown.

<u>Kyle Walbly and Shaunice Moore</u>, the owners were present and stated they were excited to be opening soon.

<u>Mr. Camp</u> made a motion to approve **VRB 20-147, Conditional Use (7 E. Franklin Street)**. <u>Mrs.</u> <u>Greenwood</u> seconded the motion. The clerk called the roll. Mr. Camp, yes; Mrs. Greenwood, yes; Mrs. Bowersock, yes; Mr. Owens, yes. The motion passed 4-0.

OPEN DISCUSSION

RECORD OF PROCEEDINGS Minutes of Bellbrook Village Review Board Meeting January 6, 2021

<u>Mrs. Greenwood</u> explained that she watched the video of the last meeting in which permits for signs at 129 W Franklin were being approved. The signs were put up before a permit was even requested. She recalls at least four other times when signs were installed before getting approval from the board. Awareness needs to be raised of the process. Staff is creating information for businesses.

<u>Mr. Owens</u> asked if something can be done when a business closes but a sign is still posted. Mrs. Hansen explained that the new Sign code does address this issue. This code will most likely be put in place the beginning of 2021.

<u>Mr. Owens</u> also commented on the electronic sign at the Presbyterian Church. The board had approved that sign with a limitation to the amount of motion allowed. He saw that recently the sign included some movement, and he would like to know if that is allowed. Staff will review the sign and approval. <u>Mrs.</u> <u>Greenwood</u> also commented that she had not considered that the light would be on throughout the night.

<u>ADJOURN</u>

Being no further business to come before this regular session of the Chairman declared the meeting adjourned at 6:20 pm.

Jeff Owens, Chairman

Pamela Timmons, Clerk of Council



To: Village Review Board

From: Jessica Hansen, Planning & Zoning

Date: April 29, 2021

Subject: 13 S Main St, Bellbrook Ohio 45305, 21-30 Projecting Sign for Blaze Taxidermy

Summary

The request is to install a projecting sign to replace the current one at 13 S. Main St.

Applicant Information:

- Applicant Name: Brian Burns
- Property Owner: Tess Augustine
- Address: 13 S Main St.



Property information:

- Parcel Number: L35000200050004800
- **Bellbrook Comprehensive Plan:** Historic Mixed-Use Downtown-Area that represents traditional downtown Bellbrook area with a mixture of uses and historic structures.
- Current Zoning: B-4 Central Business District.

Sign Dimensions:

Height: 28" Width: 44" Total: 8.55 Sq. Ft.

Location: Mounted where the previous sign was located.

Material: Alumnacore for sign face, iron pipe for frame.

Sign:



Figure 1 Location of Sign

Figure 2 Sign Design

Relevant Code Information:

In no case should the sign or its supports extend above the highest point of the building supporting the sign. A sign may project from a building beyond the property line and over a public sidewalk providing: (1) it does not intrude more than 3/4 of the sidewalk width; and (2) it clears the sidewalk by ten (10) feet. **18.20B(4)(A)(1)** (1) Projecting: No projecting sign shall be larger than thirty-six (36) square feet total exposed faces, except at the corner of two (2) public streets. Projecting signs attached to corners of buildings facing two (2) public streets may be of a size equivalent to the total size allowed for projecting signs shall be larger (a total 72 square feet), in which case, no other sign shall be permitted. If less than the allowable area is used, the remaining allowable area may be used to establish one (1) other projecting or flat sign on the respective intersecting building faces. Discussion:

The sign meets all current zoning regulations, staff recommends the Village Review Board approve the request for a projecting sign at 13 S. Main Street in Bellbrook Ohio.



CITY OF BELLBROOK

ZONING PERMIT - SIGNS

15 EAST FRANKLIN STREET, BELLBROOK, OHIO 45305 (937) 848-4666 <u>WWW.CITYOFBELLBROOK.ORG</u>

DATE RECEIVED 4 15 1001 STAFF USE APPLICATION # 31-30
APPLICANT INFORMATION
PROPERTY ADDRESS 13 5 Moin St. ZONING DISTRICT Old Village District
PROPERTY OWNER Tess Augustine PHONE NUMBER 937-271-5254
APPLICANT NAME Brian Burns PHONE NUMBER 937-684-6953
Applicant EMAIL brianburns, biz & gmail.com
REQUEST INFORMATION
BUSINESS NAME Blaze Taxidermy
Business Mailing Address 2157 5 Linda Dr. Bellbrook OH 49305
SIGN REQUEST NEW PERMANENT SIGN 🗹 SIGN REFACE 🗆 TEMPORARY 🖾 OTHER 🗆
SIGN TYPE GROUND PROJECTING ROOF WALL SANDWICH BOARD BANNER OTHER
SIGN DIMENSIONS HEIGHT 28" WIDTH 44" AREA 8.5 SQUARE FEET BUILDING FRONTAGE 18 LINEAR FEET
Sign Location Front Yard \square Side Yard \square Rear Yard \square Sign Height 13 Feet (from ground to top of sign)
SIGN MATERIALS Iron Pipe for the frame and painted aluminum for the sign.
ADDITIONAL COMMENTS This sign will take up the same space and it will
be located in the same space as the current Miami Valley Taxiderony sigh

PLEASE PROVIDE AN ILLUSTRATION WHICH INCLUDES A COLOR RENDERING OF THE SIGN AND THE LOCATION OF THE SIGN ON THE BUILDING AND/OR PROPERTY.

I UNDERSTAND THAT APPROVAL OF THIS APPLICATION DOES NOT CONSTITUTE APPROVAL FOR ANY ADMINISTRATIVE REVIEW, CONDITIONAL USE PERMIT, VARIANCE, OR EXCEPTION FROM ANY OTHER CITY REGULATIONS WHICH ARE NOT SPECIFICALLY THE SUBJECT OF THIS APPLICATION. I UNDERSTAND THAT APPROVAL OF THIS APPLICATION DOES NOT CONSTITUTE APPROVAL OF A BUILDING OCCUPANCY PERMIT. I UNDERSTAND FURTHER THAT I REMAIN RESPONSIBLE FOR SATISFYING REQUIREMENTS OF ANY PRIVATE RESTRICTIONS OR COVENANTS APPURTENANT TO THE PROPERTY.

I CERTIFY THAT I AM THE APPLICANT AND THAT THE INFORMATION SUBMITTED WITH THIS APPLICATION IS TRUE AND ACCURATE TO THE BEST OF MY KNOWLEDGE AND BELIEF. I UNDERSTAND THAT THE CITY IS NOT RESPONSIBLE FOR INACCURACIES IN INFORMATION PRESENTED, AND THAT INACCURACIES MAY RESULT IN THE REVOCATION OF THIS ZONING CERTIFICATE AS DETERMINED BY THE CITY. I FURTHER CERTIFY THAT I AM THE OWNER OR PURCHASER (OR OPTION HOLDER) OF THE PROPERTY INVOLVED IN THIS APPLICATION, OR THE LESSEE OR AGENT FULLY AUTHORIZED BY THE OWNER TO MAKE THIS SUBMISSION.

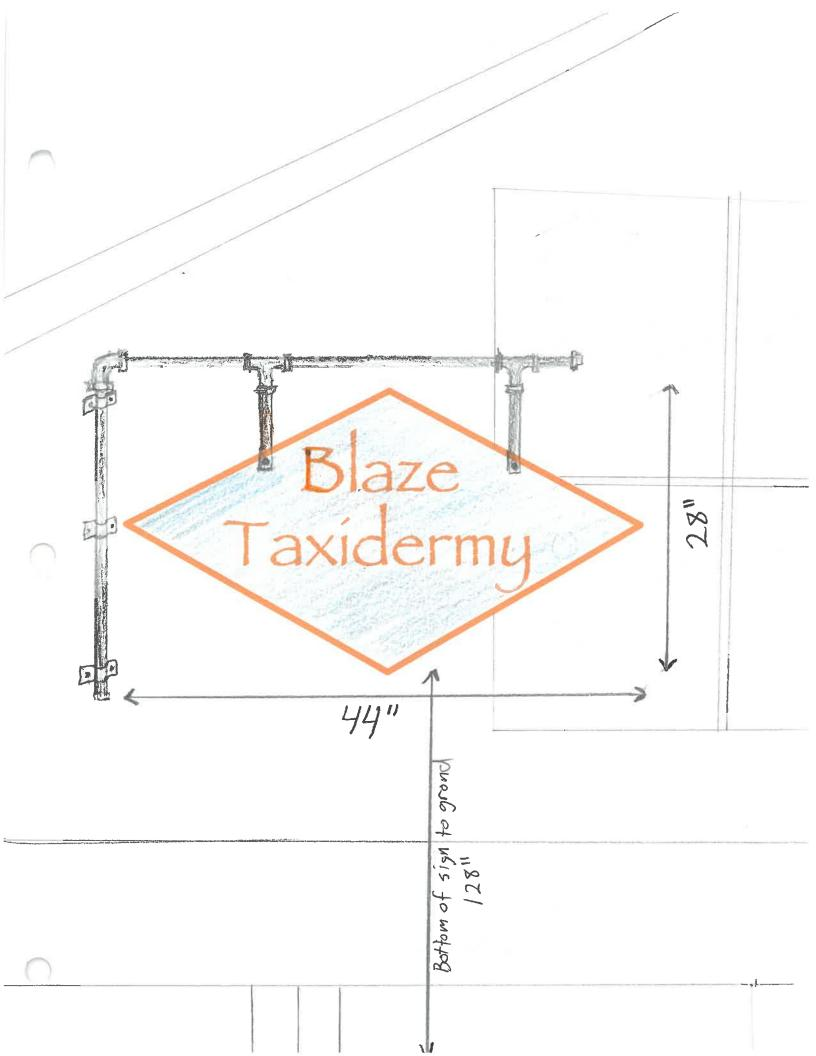
I CERTIFY THAT STATEMENTS MADE TO ME ABOUT THE TIME IT TAKES TO REVIEW AND PROCESS THIS APPLICATION ARE GENERAL. I AM AWARE THAT THE CITY HAS ATTEMPTED TO REQUEST EVERYTHING NECESSARY FOR AN ACCURATE AND COMPLETE REVIEW OF MY PROPOSAL; HOWEVER, AFTER MY APPLICATION HAS BEEN SUBMITTED AND REVIEWED BY CITY STAFF, I UNDERSTAND IT MAY BE NECESSARY FOR THE CITY TO REQUEST ADDITIONAL INFORMATION AND CLARIFICATION.

I HEREBY CERTIFY, UNDER PENALTY OF PERJURY, THAT ALL THE INFORMATION PROVIDED ON THIS APPLICATION IS TRUE AND CORRECT.

APPLICANT SIGNATURE_

 DATE_	3]_	3	[/_	2/	1
 				-	- '		-

	OFFICE US	SEONLY			
PERMIT FEE	PAYMENT TYPE	Review A	UTHORITY	128.01	
\$ 50.00	CASH CHECK 4		BZA	VRB	
	A				
APPROVED-CONDITIONS	STAFF SIGNATURE		_ DATE_		





То:	The Village Review Board
From:	Jessica Hansen, Planning & Zoning Assistant
Date:	April 29, 2021
Subject:	VRB Staff Report, 21-39 100 E Franklin Demo Request

Summary

A request has been submitted to demolish **100 E. Franklin Street, Bellbrook, OH 45305**. The claim is that the building is beyond repair and that the cost of repairs would be too substantial to complete said repairs.

Applicant Information:

- Applicant Name: Nathan Clemens
- Applicant Address: 3899 Indian Ripple Road, Suite G, Beavercreek, OH 45440
- Property Owner: Dennis Edwards
- **Contractor**: Nathan Clemens

Property/Request Information:

- Parcel ID: L35000100060013000
- Acres: .8000
- Flood Plain: There is a portion of Flood Plain in the northern section of the property.
- Last sold in: 2019 for 72,000
- Appraised Land: 32,129.00
- Appraised Building: 37,360.00
- Applicant Stated Cost to Repair: \$295,000
- Previous Demolition Requests: (1) In December of 2016 Jonathon Burkhardt or Burkhardt Engineering approached Eileen about the process for Demolition, however, it did not proceed.
 (2) 5-08-1995 Demolition Request by Mr. Barnett, Request denied based on an inaccurate interpretation of the code.
- Amount needed per month to recoup cost (10 years): (\$295,000 + \$72,000)/120 = \$3083.33 Note: This is without taxes, fees, and annual percentage rates (APR)
- Amount needed per month to recoup cost (20 years) (\$295,000 + \$72,000)/240 = \$1541.66 Note: This is without taxes, fees, and annual percentage rates (APR)
- Mortgage Calculation (Credit Karma): \$367000 @ 4% APR for 30 years approximately \$1752.00
- Rent in Bellbrook (largest percentile): 58.3% of renters pay \$500-\$999 per month (according to 2019 US CENSUS ACS)
- Mortgage (largest percentile): 35.2% of Residents pay \$1000 -\$1499 month (according to 2019 US CENSUS ACS)

- Violation History: Violations for every year dating back to 2013 Ranging from structural to grass violations. Minutes from 1995 meeting indicated violations were apparent even back then.
- Sales History:

ale Details

SALE DATE	SALE TYPE	PRICE
1/29/1992	LAND	\$0.00
1/17/1995	LAND & BUILDING	\$0.00
12/24/2003	LAND & BUILDING	\$51,000.00
11/2/2004	LAND & BUILDING	\$58,000.00
9/16/2016	LAND & BUILDING	\$56,000.00
1/12/2017	LAND & BUILDING	\$0.00
8/22/2018	LAND & BUILDING	\$0.00
9/23/2019	LAND & BUILDING	\$72,000.00

Location:



The property is located approximately 275 feet west from the intersection of E. Franklin Street and Washington Mill Rd. **Zoning:**

B-4: 12.01 "INTENT: This district is designed to provide for a restricted variety of retail stores and related activities and for office buildings and service establishments which occupy the prime retail frontage in the Central Business District, and which serve the comparison, convenience and service needs of a consumer population well beyond the corporate boundaries of the Municipality. The district regulations are also designed to provide for a centrally located major shopping complex which will be serviced with conveniently located off-street parking compounds and safe pedestrian movement, but to exclude non-retail uses which generate a large volume of truck traffic.

Village District: 14.01

It is also the intent of this ordinance to recognize the history of the area as well as human values a As such, the intent of this ordinance is to regulate demolition and guide new development and construction in the Village District. In no manner is this ordinance to be interpreted to interfere with the day to day activities and normal periodic maintenance of any home or structure and basic property rights. No attempt is made to create a situation of undue financial strain upon any business or resident.

Guidelines for the Old Village 4.1 Demolition

It is the intent of the Old Village Ordinance to discourage demolitions. If the Village Review Board finds cause to believe that there are feasible and prudent alternatives to demolition, then the request for a Certificate of Appropriateness will be denied. The Village Review Board may consult with an appraiser, a building contractor and/or other professional person, for information required in making its determination. Form VRB-2 is available as an optional form to assist the Village Review Board in that regard. If the information supplied on the Form VRB-2 indicates that the property could be repaired and leased at an annual rent which would produce a gross return of ten percent on the owner's investment, then the Village Review Board may conclude that there is at least one feasible and prudent alternative to demolition.

If the Village Review Board determines that there are feasible and prudent alternatives to demolition, it will so inform the applicant and will afford the applicant a period of 180 days to file a written response. Upon receiving that response the Village Review Board shall reconsider the matter based upon the entire record then on file. If the Village Review Board makes a final determination that there are no feasible and prudent alternatives to demolition, then it will inquire into any new use to which the applicant may propose to put the property following demolition. If the Village Review Board determines that the objectives of Article 14 of the Zoning Code would be served best by a conversion of the land to the proposed use, then it may approve demolition, subject to the posting of a bond in such amount as the Village Review Board deems adequate for ensuring that the conversion will occur.

Recorded Easements: No recorded easements on the property.

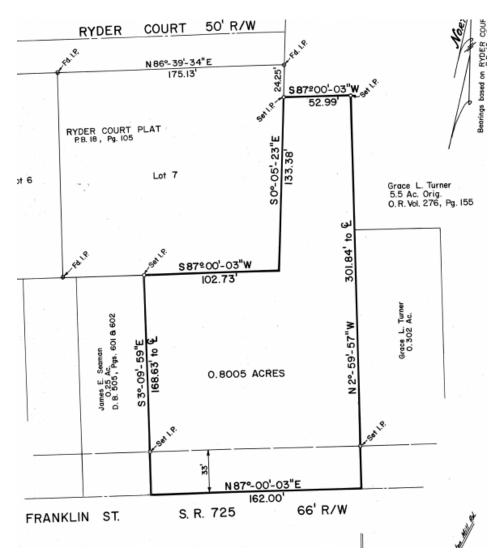


Figure 2 Survey Record

Main Structure Square Footage and Dimensions:

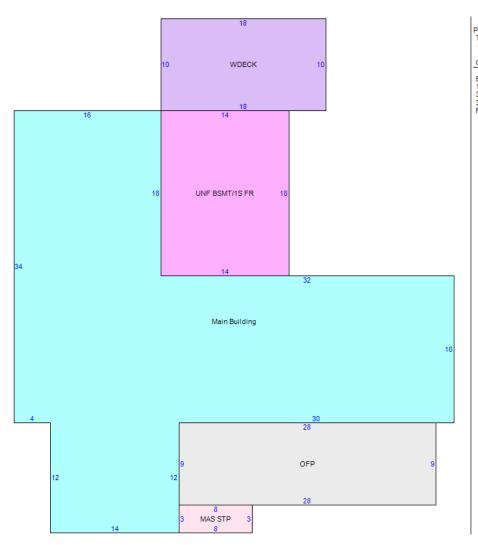




Figure 3 Greene County Auditor's Home Record

Statement from AL Kuzma Greene County Building Regulations Director:

4/27/2021

Hello, Jessica;

The Building has some serious, extensive structural damage, which will be quite expensive to repair and/or replace. Cost analysis would probably indicate little profit to be made short term. I have seen similar structures made habitable again.

Historical significance and nostalgia also play into the equation.

What is usually not acceptable is temporary solutions and an extensive construction schedule. It is probably more cost effective to demo and build a new structure. Also, more energy efficient, safer and longer lasting

Thank you

AL Kuzma, CBO

100 E. Franklin Street. 21-39

Bellbrook Property Maintenance Code:

1450.15 DEMOLITION.

(a) In General. The Code Official may order the owner of premises upon which is located any structure or part thereof which, in the Code Official's judgment, is so deteriorated or dilapidated or has become so out of repair as to be dangerous, unsafe, unsanitary or otherwise unfit for human habitation, occupancy or use, and cannot reasonably be repaired, to raze and remove such structure or part thereof, or, if it can be made safe by repairs, to repair it and make it safe and sanitary or to raze it and remove it at the owner's option, or, where there has been a cessation of normal construction without completion of any structure for a period of more than two years, to raze and remove such structure or part thereof.

(b) Unreasonable Repairs. Whenever the Code Official determines that the cost of such repairs would exceed 100 percent of the current value of such structure, such repairs shall be presumed to be unreasonable and it shall be presumed, for the purpose of this section, that such structure is a public nuisance which may be ordered to be razed without option on the part of the owner to repair. Any such affected property owner may appeal the decision of the Code Official to the Bellbrook Property Review Commission.

Discussion

The Village Review Board should decide whether or not it is feasible to allow the structure at 100 E Franklin to currently stand as it exists today, or if the applicant's demolition request is appropriate in this situation to allow for demolition of the structure. It is known that the structure has been in disrepair for at minimum 26 years according to City records. It is also apparent from pictures and City inspections that the building is unsafe and unfit for occupancy. Additionally, since 2013 it has become evident that the property is a nuisance property.

The repair estimates provided by Mr. Clemens who is a Developer are substantial. Both the Property Maintenance Code and Article 14 state as to not cause any undue financial strain on a property owner when it comes to demolition or repair. Furthermore, the Property Maintenance Code states that should the cost of repair exceed %100 of the current value of the structure, such repairs would be deemed unreasonable. The value according to the Greene County Auditor is \$37,360 the stated repairs would well exceed this amount. Furthermore, calculations of rent for 10, & 20 years or even a mortgage for 30 years are well about the norm for what residents pay in Bellbrook. It is the duty of the Village Review Board to help protect Bellbrook's history but we must also remember that it must not be at the cost of others.

21-39

APPLICATION FOR CERTIFICATE OF APPROPRIATENESS

This application should be used for demolitions (Section 4.1 of the Guidelines, structural modifications (Section 4.2), construction of a new main building (Section 4.3), and erection of a sign (Section 4.4). A separate application must be completed for each property involved in the proposed change. Each blank must be filled; if a question does not apply, write "N/A" in the blank. If the provided space is insufficient for an answer, attach additional pages identifying the address of the property affected and the question number to which the answer relates. Attach any required plans or drawings. PRINT LEGIBLY OR TYPE. THE APPLICATION MUST BE SIGNED BY THE OWNER AND THE APPLICANT.

GENERAL INFORMATION

ADDRESS OF PROPERTY AFFECTED:

REASON WHY DEMOLITION IS DESIRED: Structure is beyone repair and needs to be demolished. Future realestate will go in its place and will increase the						
value of the property.						
PROPOSED USE FOLLOWING DEMOLITION: Single Family Residential new construction						

	NATURE	of Modifi	CATION				
	EXTENUA	TING CIRC	UMSTANC	ES (IF AN)	()		
SIGN (ADI	DITION, RE	DESIGN O	RLIGHTIN	G)			
CONSTRU	ICTION OF	A NEW MA		NG			
6. TYPE OF BUILDING	G (CHECK (ONE)	_X		TIAL		INDUSTRIAL
					CIAL		INSTITUTIONAL
				OTHER			
7. PRESENT TYPE O	F USE (PEI		ORDINANO	CE LISTING)		
ARTICLE # 12, SEC.	12.02 (1)(l)	- CENTRAL	BUSINES	S DISTRIC	т		
8. PROPOSED TYPE	OF USE (F	PER ZONIN	G ORDINA	NCE LISTI	NG)		
ARTICLE # 12, SEC.	12.02 (1)(I)	- CENTRAL	BUSINES		т		
9. PRESENT ZONING	G DISTRICT	CHECK (ONE):				
7 <u></u>	R-1AA		R-1A	ñ	_R-1B		R-2
	R-3		0-1		_B-1		B-2
	B-3		B-4		_A-1		
10. BESIDES THE OL THE AFFECTED PRO	D VILLAGE EPRTY AR	DISTRICT E (CHECK	PLAN OVE ALL THAT	ERLAY, OTI APPLY):	HER OVER	LAY ZONES	WHICH APPLY TO
	WP OR W	0		_FLOODPL	AIN.	X	NONE
11. AGE OF BUILDIN	IG	120 yea	18	-			

12. PRIMARY TYPE	E OF CONSTRUCTION (CHE	ŀ	Application for Certificate of Appropriateness	
_	WOOD FRAME		_BRICK BE	ARING WALL
	STRUCTURAL STEEL		MASONRY	//STONE BEARING WALL
		E	OTHER	
13. BUILDING SIZE	(APPROXIMATE):	WIDTH		DEPTH
A. NUM	BER OF STORIES			
B. HEIGH	IT (GRADE TO ROOF CRES	T) <u>16'</u>		
C. WINE	OOW OR DOOR CHANGES (1) ORIGINAL SIZE OF WI	NDOW		
	(2) PROPOSED SIZE OF V	VINDOW		
	(3) ORIGINAL SIZE OF DO	OR		
	(4) PROPOSED SIZE OF D	DOOR	-	
14. LOT SIZE:	WIDTH	DEPTH		
	AREA OF LOT:	0.8 Acres		

ATTACH A WRITTEN DESCRIPTION OF DETAILS OF PROPOSED WORK ALONG WITH THE FOLLOWING:

CONSTRUCTION PLANS, SITE PLAN(S) OR DRAWING(S) SHOWING THE STRUCTURE, THE LOT LINES, THE PROPOSED PROJECT AREA, INCLUDING SETBACKS FOR THE ZONING DISTRICT.

FOR NEW SIGNS, SIGN RE-DESIGNS OR CHANGES IN SIGN LIGHTING, SUBMIT A DIAGRAM OR SCHEMATIC OF THE PROPOSED SIGN INCLUDING DIMENSIONS AND THE PROPOSED PLACEMENT ON STRUCTURE OR LOT.

FOR STRUCTURAL MODIFICATIONS WHICH REPLACE EXISTING DOORS, WINDOWS, OR SIMILAR FEATURES WITH NO SIZE CHANGES OR STYLE CHANGES ON STRUCTURES CONSTRUCTED PRIOR TO 1945, SUBMIT CUT SHEETS OR DRAWING OF PROPOSED REPLACEMENT ITEMS.

FOR STRUCTURAL MODIFICATIONS WHICH CHANGE OR ADD ARCHITECURAL FEATURES ON A STRUCTURE CONSTRUCTED PRIOR TO 1945, PLEASE PROVIDE A DETAILED DRAWING SHOWING THE ARCHITECTURAL FEATURES AFFECTED OR ADDED AND THE PLACEMENT OF SUCH ARCHITECTURAL FEATURES ON THE STRUCTURE.

FOR ARCHITECTURAL FEATURES PROPOSED TO BE REMOVED, PROVIDE A WRITTEN JUSTIFICATION WHY SUCH ARCHITECTURAL FEATURES SHOULD BE REMOVED, INCLUDING A DRAWING OF BOTH THE EXISTING AND PROPOSED AREA(S) OF WORK.

THE OWNER AND THE APPLICANT DO HEREBY CERTIFY THAT THE INFORMATION AND STATEMENTS CONTAINED HEREIN AND IN THE ACCOMPANYING MATERIALS ARE, TO THE BEST OF THEIR KNOWLEDGE, TRUE AND CORRECT AND ACCEPT RESPONSIBILITY FOR THE SAME.

OWNER:		DATE:
PRINTED NAME:	Dennis Edwards	
APPLICANT: PRINTED NAME:	Add/ Nathan Clemens	DATE:

BASED UPON THE STATEMENTS FOUND IN THE ABOVE APPLICATION, THE PROPOSED APPLICATION FOR A CERTIFICATE OF APPROPRIATENESS IS FOUND TO COMPLY WITH THE CITY OF BELLBROOK ZONING ORDINANCES AND THE PERMIT IS HEREBY GRANTED BY APPROVAL OF THE VILLAGE REVIEW BOARD ON

CITY OF BELLBROOK ZONING INSPECTOR

DATE:

Application for Certificate of Appropriateness

WORK SHEET FOR DEMOLITION REQUEST

Certification of Appraiser (Individual must be Certified Appraiser)

The undersigned hereby certifies that:

(1) I am generally familiar with real estate values and leasing rates within the City of Bellbrook

(2) I have inspected the property located in the City of Bellbrook at 100 E. Franklin

(3) It is my opinion that the property at that location has a present market value of

\$ \$75,000 (land)

(4) I believe that the following repairs should be completed so that the property may be leased at its present or most recent use:

Complete Demolition Recommended because of cost to get this home safe is far too great.

Complete foundation Repairs, missing structural bearing points

Complete framing repairs needed, rotted out headers, floor joist, etc., replace sub sheeting on roof and walls. New roof shingles and new siding needed.

All new interior: windows, doors, sub floor, insulation, drywall, flooring, cabinets, trim, counter tops, painting, appliances

(5) If the above repairs were made, I believe that the fair amount of an annual lease would be:

Signature

4.10.21 Date

Certification of Contractor

The undersigned hereby certifies:

1) That I am

Nathan Clemens of R.M. Clemens Co. (Title) (Company Name)

a General Contractor who regularly undertakes construction projects in and around Bellbrook, Ohio.

2) I have inspected the property described in the attached Certificate of Appraisal and I am competent to provide an estimate of a fair charge for performing the repairs which the appraiser mentions.

I estimate that a fair charge for performing the stated repairs would be

Sionature 370,000:33 3,003.33 3,0041.000

\$295,000

4.10.21 Date

FORM VRB 2-1



To: Village Review Board

From: Jessica Hansen, Planning & Zoning

Date: April 29, 2021

Subject: 76 Bellbrook Plaza, Bellbrook Ohio 45305, 21-41 Sign for Knot Your Average Massage

Summary

The request is to install a wall sign at 76 Bellbrook Plaza.

Applicant Information:

- Applicant Name: Cody Amstutz
- Property Owner: Brian Koch
- Property Owner Address: 76 Bellbrook Plaza.



Property information:

- Parcel Number: L35000100020007700
- **Bellbrook Comprehensive Plan:** Historic Mixed-Use Downtown-Area that represents traditional downtown Bellbrook area with a mixture of uses and historic structures.
- Current Zoning: B-4 Central Business District.

Sign Dimensions:

Height: 4 feet Width: 4 feet Total: 16 square feet.

Location: Next to the building located on the wall.

Material: Vinyl

Sign:



Figure 1 Location of Sign



Figure 2 Sign Design, only circled area

Relevant Code Information:

18.20(B)(4)(a) (2) Flat:

No sign attached flat against the face of a building or painted thereon, shall be larger than forty (40)

square feet and shall not extend more than twelve (12) inches from the building face.

18.20(B)(3)(b)Flat:

Flat signs may take any shape or any direction across the facade of a building provided it

conforms to the general character of the building to which it is attached. No flat sign shall project

Discussion:

The sign meets all current zoning regulations, staff recommends the Village Review Board approve the request for a Flat sign at 76 Bellbrook Plaza.



CITY OF BELLBROOK

ZONING PERMIT - SIGNS

15 EAST FRANKLIN STREET, BELLBROOK, OHIO 45305 (937) 848-4666 WWW.CITYOFBELLBROOK.ORG

DATE RECEIVED 11/13/CO21 STAFF USE APPLICATION # 21-211
APPLICANT INFORMATION
PROPERTY ADDRESS <u>FU BEILOROCK PLAZA</u> ZONING DISTRICT
PROPERTY OWNER
APPLICANT NAME COOLY AMSTUTZ PHONE NUMBER 9373212039
APPLICANT EMAIL Igotyourback 08@gmail.com
REQUEST INFORMATION
BUSINESS NAME KNOT YOUR AVERAGE MASSAGE
BUSINESS NAME KNOT YOUR AVERAGE MASSAGE BUSINESS MAILING ADDRESS THE BELIDROOK PLAZA BELIBROOK, OTT
SIGN TYPE GROUND PROJECTING ROOF WALL SANDWICH BOARD BANNER OTHER
SIGN DIMENSIONS HEIGHT WIDTH AREA SQUARE FEET BUILDING FRONTAGE LINEAR FEET
SIGN LOCATION FRONT YARD SIDE YARD REAR YARD SIGN HEIGHT FEET (FROM GROUND TO TOP OF SIGN)
SIGN MATERIALS VINYL OVERLAW
Additional Comments on building next to window - Que Logo

PLEASE PROVIDE AN ILLUSTRATION WHICH INCLUDES A COLOR RENDERING OF THE SIGN AND THE LOCATION OF THE SIGN ON THE BUILDING AND/OR PROPERTY.

I UNDERSTAND THAT APPROVAL OF THIS APPLICATION DOES NOT CONSTITUTE APPROVAL FOR ANY ADMINISTRATIVE REVIEW, CONDITIONAL USE PERMIT, VARIANCE, OR EXCEPTION FROM ANY OTHER CITY REGULATIONS WHICH ARE NOT SPECIFICALLY THE SUBJECT OF THIS APPLICATION. I UNDERSTAND THAT APPROVAL OF THIS APPLICATION DOES NOT CONSTITUTE APPROVAL OF A BUILDING OCCUPANCY PERMIT. I UNDERSTAND FURTHER THAT I REMAIN RESPONSIBLE FOR SATISFYING REQUIREMENTS OF ANY PRIVATE RESTRICTIONS OR COVENANTS APPURTENANT TO THE PROPERTY.

I CERTIFY THAT I AM THE APPLICANT AND THAT THE INFORMATION SUBMITTED WITH THIS APPLICATION IS TRUE AND ACCURATE TO THE BEST OF MY KNOWLEDGE AND BELIEF. I UNDERSTAND THAT THE CITY IS NOT RESPONSIBLE FOR INACCURACIES IN INFORMATION PRESENTED, AND THAT INACCURACIES MAY RESULT IN THE REVOCATION OF THIS ZONING CERTIFICATE AS DETERMINED BY THE CITY. I FURTHER CERTIFY THAT I AM THE OWNER OR PURCHASER (OR OPTION HOLDER) OF THE PROPERTY INVOLVED IN THIS APPLICATION, OR THE LESSEE OR AGENT FULLY AUTHORIZED BY THE OWNER TO MAKE THIS SUBMISSION.

I CERTIFY THAT STATEMENTS MADE TO ME ABOUT THE TIME IT TAKES TO REVIEW AND PROCESS THIS APPLICATION ARE GENERAL. I AM AWARE THAT THE CITY HAS ATTEMPTED TO REQUEST EVERYTHING NECESSARY FOR AN ACCURATE AND COMPLETE REVIEW OF MY PROPOSAL; HOWEVER, AFTER MY APPLICATION HAS BEEN SUBMITTED AND REVIEWED BY CITY STAFF, I UNDERSTAND IT MAY BE NECESSARY FOR THE CITY TO REQUEST ADDITIONAL INFORMATION AND CLARIFICATION.

HEREBY CERTIFY, UNDER PENALTY OF PERJURY, THAT ALL THE INFORMATION PROVIDED ON THIS APPLICATION IS TRUE AND CORRECT.

	mstutty
--	---------

DATE 04/10/21

	OFFICE	USE ONLY
PERMIT FEE	PAYMENT TYPE	REVIEW AUTHORITY
\$ 50		
APPROVED-CONDITIONS	STAFF SIGNATURE	Date//



To: Village Review Board

From: Jessica Hansen, Planning & Zoning

Date: April 29, 2021

Subject: 129 W Franklin St, Bellbrook Ohio 45305, 21-49 Sign for Art Town

Summary

The request is to install a revised sign at 129 W Franklin St to replace the Zetland sign.

Applicant Information:

- Applicant Name: John Landsiedel & Rick Martin
- Property Owner: Lak Enterprises III LLC/ L&L Diversified Development
 Soon to be L & L Diversified.
- Property Owner Address: 129 W Franklin St.



Property information:

- Parcel Number: L35000100020012700
- **Bellbrook Comprehensive Plan:** Historic Mixed-Use Downtown-Area that represents traditional downtown Bellbrook area with a mixture of uses and historic structures.
- Current Zoning: B-4 Central Business District.

Sign Dimensions:

Height: 24 inches Width: 71 inches Total: 11.83 Square-feet per side

Location: Adjacent to the Franklin right-of-way.

Material: Alumacore

Alumacore is a double-sided aluminum clad sign panel with a corrugated plastic core. Its innovative corrugated polypropylene core creates a lightweight easy to install product with maximum durability.

Sign:



Figure 1 Old Sign

Figure 2 New Sign

Relevant Code Information:

18.20(B)(3)(c) Freestanding<u>:</u>

No free standing sign shall be mounted on the roof of a building nor shall it reach a greater height than the

lowest point of the cornice of the building or facility it represents. In no case shall any portion of a free standing sign be located off the property of the facility it represents. All such signs shall be allowed the same area and be subject to the restrictions outlined for projecting signs.

18.20(B)(4)(a)(3) <u>Free Standing:</u>

No free standing sign shall be larger than thirty-six (36) square feet total exposed faces.

Discussion:

The sign meets all current zoning regulations, staff recommends the Village Review Board approve the request for a Free Standing Sign at 129 W Franklin St.



CITY OF BELLBROOK

ZONING PERMIT - SIGNS

15 EAST FRANKLIN STREET, BELLBROOK, OHIO 45305 (937) 848-4666 WWW.CITYOFBELLBROOK.ORG

DATE RECEIVED 1 27 2021 STAFF USE APPLICATION # 21-49					
APPLICANT INFORMATION					
PROPERTY ADDRESS 129 W FRANKLIN STREET ZONING DISTRICT					
PROPERTY OWNER DAY GNOSIEDEL COLO DE HONE NUMBER 137.671-8895					
APPLICANT NAME COM LOW SIEDEL PHONE NUMBER					
APPLICANT EMAIL DH LANDSIEDELC G MAIL. COM					
REQUEST INFORMATION					
BUSINESS NAME _ LAL DIVERSIFIED DEVELOPMENT LLC					
Business Mailing Address					
Sign Request New Permanent Sign 🗆 Sign Reface 🖾 Temporary 🖾 Other 🗆					
SIGN DIMENSIONS HEIGHT WIDTH AREA SQUARE FEET BUILDING FRONTAGE LINEAR FEET					
SIGN LOCATION FRONT YARD SIDE YARD REAR YARD SIGN HEIGHT FEET (FROM GROUND TO TOP OF SIGN)					
SIGN MATERIALS					
Additional Comments					

PLEASE PROVIDE AN ILLUSTRATION WHICH INCLUDES A COLOR RENDERING OF THE SIGN AND THE LOCATION OF THE SIGN ON THE BUILDING AND/OR PROPERTY.

I UNDERSTAND THAT APPROVAL OF THIS APPLICATION DOES NOT CONSTITUTE APPROVAL FOR ANY ADMINISTRATIVE REVIEW, CONDITIONAL USE PERMIT, VARIANCE, OR EXCEPTION FROM ANY OTHER CITY REGULATIONS WHICH ARE NOT SPECIFICALLY THE SUBJECT OF THIS APPLICATION. I UNDERSTAND THAT APPROVAL OF THIS APPLICATION DOES NOT CONSTITUTE APPROVAL OF A BUILDING OCCUPANCY PERMIT. I UNDERSTAND FURTHER THAT I REMAIN RESPONSIBLE FOR SATISFYING REQUIREMENTS OF ANY PRIVATE RESTRICTIONS OR COVENANTS APPURTENANT TO THE PROPERTY.

I CERTIFY THAT I AM THE APPLICANT AND THAT THE INFORMATION SUBMITTED WITH THIS APPLICATION IS TRUE AND ACCURATE TO THE BEST OF MY KNOWLEDGE AND BELIEF. I UNDERSTAND THAT THE CITY IS NOT RESPONSIBLE FOR INACCURACIES IN INFORMATION PRESENTED, AND THAT INACCURACIES MAY RESULT IN THE REVOCATION OF THIS ZONING CERTIFICATE AS DETERMINED BY THE CITY. I FURTHER CERTIFY THAT I AM THE OWNER OR PURCHASER (OR OPTION HOLDER) OF THE PROPERTY INVOLVED IN THIS APPLICATION, OR THE LESSEE OR AGENT FULLY AUTHORIZED BY THE OWNER TO MAKE THIS SUBMISSION.

I CERTIFY THAT STATEMENTS MADE TO ME ABOUT THE TIME IT TAKES TO REVIEW AND PROCESS THIS APPLICATION ARE GENERAL. I AM AWARE THAT THE CITY HAS ATTEMPTED TO REQUEST EVERYTHING NECESSARY FOR AN ACCURATE AND COMPLETE REVIEW OF MY PROPOSAL; HOWEVER, AFTER MY APPLICATION HAS BEEN SUBMITTED AND REVIEWED BY CITY STAFF, I UNDERSTAND IT MAY BE NECESSARY FOR THE CITY TO REQUEST ADDITIONAL INFORMATION AND CLARIFICATION.

I HEREBY CERTIFY, UNDER PENALTY OF PERIUSY THAT ALL THE INFORMATION PROVIDED ON THIS APPLICATION IS TRUE AND CORRECT.

APPLICANT SIGNATURE_	Man.	biefer	DATE	4,22,0

/	OFFICE	USE ONLY
PERMIT FEE	PAYMENT TYPE REVIEW AUTHORITY	
\$ Manded		
APPROVED DENIED	STAFF SIGNATURE	Date//